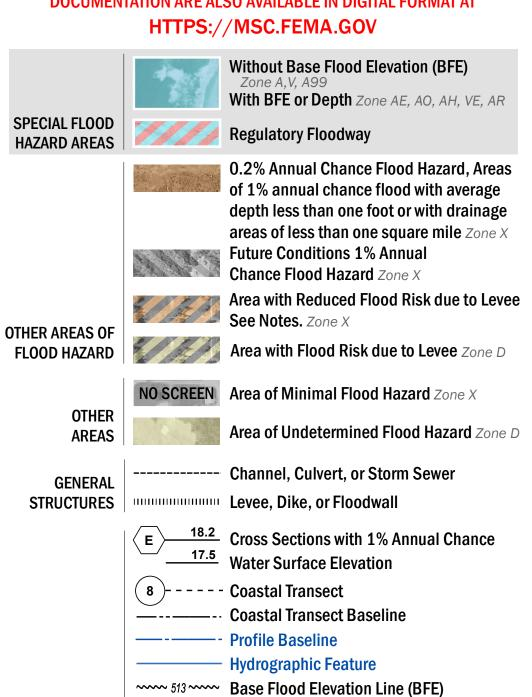


SEE FIS REPORT FOR DETAILED LEGEND AND INDEX MAP FOR FIRM PANEL LAYOUT THE INFORMATION DEPICTED ON THIS MAP AND SUPPORTING DOCUMENTATION ARE ALSO AVAILABLE IN DIGITAL FORMAT AT



Limit of Study

Jurisdiction Boundary

OTHER

FEATURES

For information and questions about this Flood Insurance Rate Map (FIRM), available products associated with this FIRM, including historic versions,the current map date for each FIRM panel, how to order products, or the National Flood Insurance Program (NFIP) in general, please call the FEMA Map Information eXchange at 1-877-FEMA-MAP (1-877-336-2627) or visit the FEMA Flood Map Service Center website at https://msc.fema.gov. Available products may include previously issued Letters of Map Change, a Flood Insurance Study Report, and/or digital versions of this map.Many of these products can be ordered or obtained directly from the website.

the current FIRM Index. These may be ordered directly from the Flood Map Service Center at the number listed


Communities annexing land on adjacent FIRM panels must obtain a current copy of the adjacent panel as well as

For community and countywide map dates refer to the Flood Insurance Study Report for this jurisdiction.To determine if flood insurance is available in this community, contact your Insurance agent or call the National Flood Insurance Program at 1-800-638-6620.

Base map information shown on this FIRM was derived from multiple sources.Road centerlines and railroad tracks were provided by PdN Mapa. El Paso City Limits were provided by the City of El Paso. Vinton City limits were provided by the Village of Vinton. Watershed boundaries were provided by the US Department of Agriculture-Natural Resources Conservation Service (USDA/NRCS). Aerial Imgaery was provided by the US department of

Agriculture - Farm Service Agency, dated 2018.

ACCREDITED LEVEE: Check with your local community to obtain more information, such as the estimated level of protection provided (which may exceed the 1-percent-annual-chance level) and Emergency Action Plan, on the levee system(s) shown as providing protection for areas on this panel. To mitigate flood risk in residual risk areas, property owners and residents are encouraged to consider flood insurance and floodproofing or other protective measures. For more information on flood insurance, interested parties should visit https://www.fema.gov/national-flood-insurance-program.



PANEL LOCATOR



NATIONAL FLOOD INSURANCE PROGRAM FLOOD INSURANCE RATE MAP

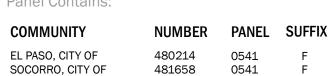
EL PASO COUNTY, TEXAS PANEL **541** OF **800**



Panel Contains:

ational Flood Insurance Program

FEMA



PRELIMINARY

JULY 8, 2020

VERSION NUMBER 2.3.3.4 **MAP NUMBER** 48141C0541F **EFFECTIVE DATE**